

## North Natomas Bike Connectivity Project

December 2008





#### **Summary**

The North Natomas Transportation Management Association (TMA) is proud of the job the City of Sacramento has done providing on and off-street bikeways in North Natomas. With its proximity to downtown and the American River Parkway, North Natomas infrastructure provides biking opportunities for recreational and commute riders.

The TMA has keen interest in promoting cycling in, out, and around North Natomas. The existing trail system has real potential for expansion to serve our 35,000 residents, but drawbacks exist and must be addressed to achieve our ridership potential. The TMA did an examination of the bikeways in our neighborhoods and has found numerous obstacles that create safety hazards, restrict pleasure and obstruct commuters during their cycling experience. Herein are actual photographs that depict flaws or needed completions to our bikeway system.

The TMA hopes to partner with the City of Sacramento to remedy these obstacles and to further promote an increase in ridership in, out, and around North Natomas.

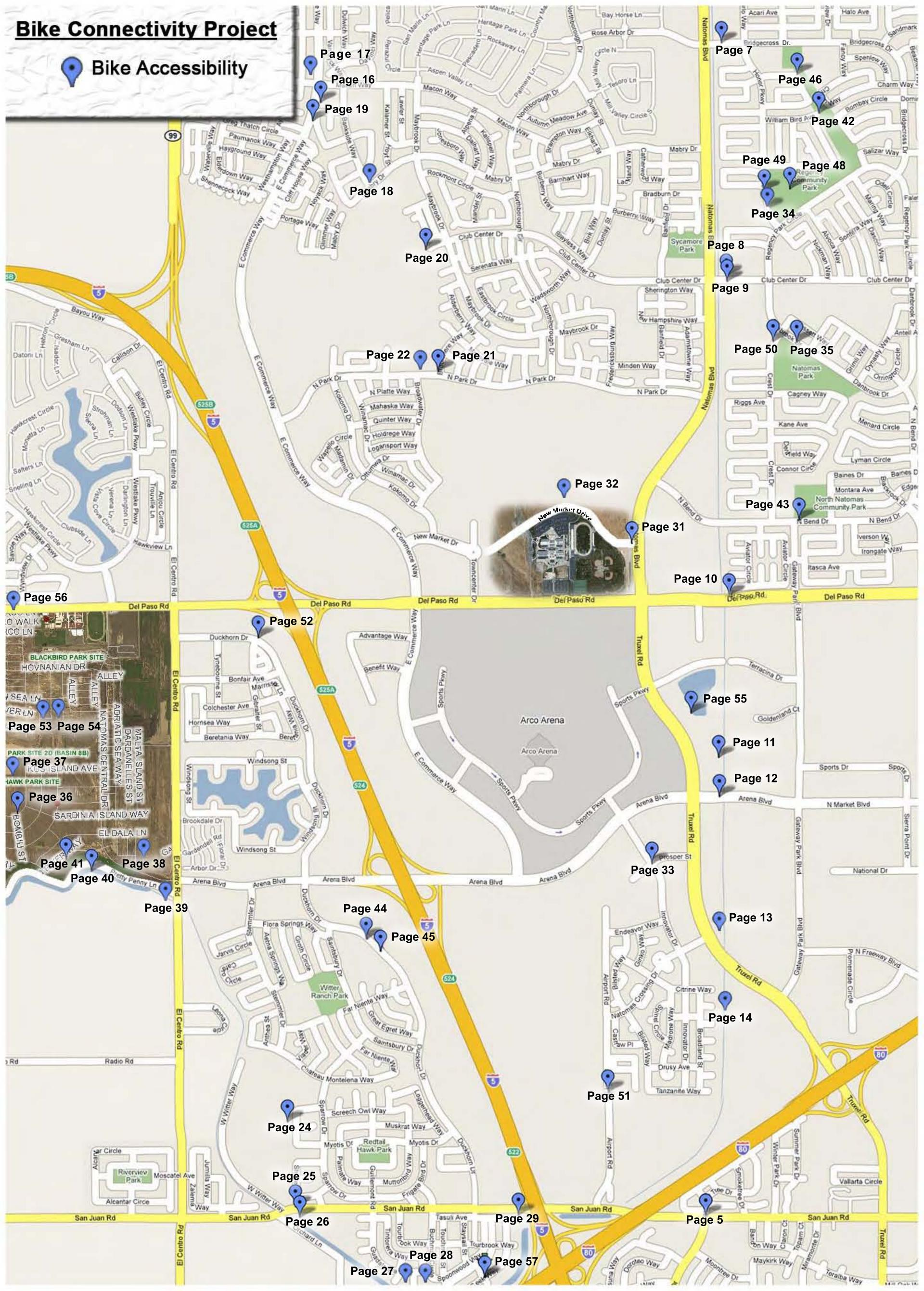
Becky Heieck, Executive Director, North Natomas Transportation Management Association 916.419.9955, 1930 Del Paso Road, #121, Sacramento, CA, 95834, <a href="https://www.NorthNatomasTMA.org">www.NorthNatomasTMA.org</a>

## **Bike Connectivity Project**

#### North Natomas Bike Connectivity December 2008

#### **TABLE OF CONTENT**

Map	Page – 3
Section 1 – San Juan Overpass	Page – 5
Section 2 – Spine Completion	Pages 7 – 14
Section 3 – Redbud Trail	Pages 16 – 22
Section 4 – Westside Path	Pages 24 – 29
Section 5 –General Issues	Pages 31 – 46
Section 6 – Fast Fixes: Signage, Cables, Gates	Pages 48 – 57



# SAN JUAN ROAD OVERPASS Page 5



San Juan Road; opportunities for bike lanes

# SPINE COMPLETION Pages 7 – 14



Bridgecross Drive *east* of Natomas Boulevard and the East Drain Canal; curb cut, crosswalk, realign trail on *south* to align with *north* trail



Club Center Drive, in front of Longs; curb cuts, median cut, crosswalk, remove bollards



Club Center Drive, across from Longs; curb cut, remove bollards



Del Paso Road, *east* and *west* of canal; way-finding signs, future bridges



Truxel Road behind Tuscaro Apartments; maintenance



Arena Boulevard, west of canal; pave median, realign trail on south side, future bridge



Prosper Street and Truxel Road; continue path to Truxel Road



Natomas Crossing Drive to Airport Road; opportunity to complete spine

REDBUD TRAIL
Pages 16 – 22



Redbud Trail, *north* end of *west* trail at E. Commerce Way; curb cut and signage



Redbud Trail *north* end of *east* trail at E. Commerce Way; curb cut and signage



Redbud Trail *east* at Ucello Way; curb cut



Redbud Trail west at Noyack Way; curb cut



Redbud Trail *east* at Club Center Drive; traffic signs



Redbud Trail *east* at Redbud Park - Brookmere Way and North Park Drive; revise curb, remove bollards



Redbud Trail *west* at North Park Drive; complete trail, remove bollards

# WESTSIDE PATH Pages 24 – 29



Bewicks Circle at San Juan Reservoir Park; continue path



San Juan Road, **south** of Shrike Circle; trail **south** to I-80; cut median, curb cut

San Juan Road, **south** of Shrike Circle; trail **south** to I-80; complete path, remove bollards

future bridge



San Juan Road, adjacent to West Canal; remove pole stumps



Alcanon Court and Cencibel Court; remove bollards



Peregrine Park at Guadalajara Way and Tempranillo Court; curb cuts



Peregrine Park trail at San Juan Road; pave bypass

# GENERAL ISSUES Pages 31 – 46





New Market Drive and Natomas Boulevard; revise design





New Market Drive at Inderkum High School west and east; redesign

### COMPLETED



Prosper Street; curb cut correctly



Honor Parkway; realign trail and curb cut



Danbrook Drive *east* of Crest Drive; curb cut, remove bollards



Swainson's Hawk Park at Bombili Street; curb cut



Po River Drive; curb cut

## **COMPLETED**



Natomas Central Drive and Po River Drive; incomplete

## **COMPLETED**



El Centro Road and Westshore Drive; path ends abruptly



Po River Drive; little access


## **COMPLETED**



Po River Drive; landscaped with no entrance to trail



William Bird Avenue at Regency Park; curb cut, remove bollard



North Bend Drive, east of Natomas Park Elementary; curb cut



Duckhorn Drive at Mercy Medical Center; curb cut, crosswalk



Duckhorn Drive at Mercy Medical Center; remove cable; remove bollards




Rich Heinrich Circle; high curb, remove bollard

## FAST FIXES – Signage, Cables, Gates Pages 48 – 57





Regency Park; way-finding sign



**South** of Bill Bean Circle and Honor Parkway; remove bollards



Crest Drive, *west*; remove cable, remove bollards



Tanzanite Park at Old Airport Road; remove gate



4788 Duckhorn Drive; remove bollards




Alboran Sea Circle at Westshore Drive; completely remove cable



Kos Island Way and Westshore Drive; completely remove cable



Behind Tuscaro Apartments at 4400 Truxel Road; curb cut



Del Paso Road at Fisherman's Lake Parkway; appropriate signage



Tice Creek Way and Tourbrook Way, Klayko Street and Tice Creek Way; locked gates